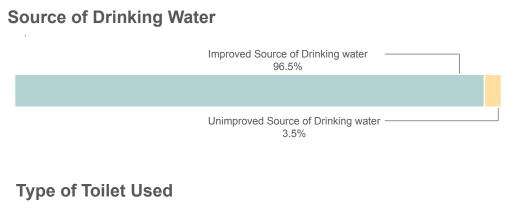
GANDAKI 🗇 PROVINCE

as of June 2021











28% of women age 15-49 years believes a husband is justified in beating his wife in various circumstances

53.6 % of women age 15-49 years believes a mother-in-law is justified in verbally abusing and threatening her daughter-in-law in various circumstance



Note*:

This is a living document. We will be continuously editing and updating with revisions.



79.5% of children age 3-4 years are developmentally on track in literacy- numeracy, physical, social-emotional, and learning domains

7.0% of children age 0-17 living with neither biological parent



as of June 2021

Adult / Child Disfunctioning



Functional difficulties in at least one domain: Seeing, Hearing, Walking, Communication

4.1%

Age 18 - 49 1.5 %

Age 02 - 04 3.0 %

Health Insurance covergae



It is one protection scheme that present the percentage of men and women covered by health insurance

Age 15 - 49 8.8 %

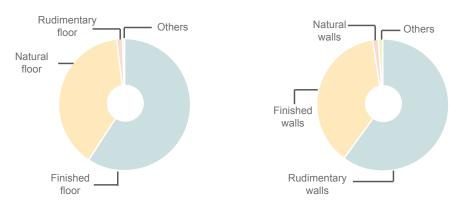
Age 05 - 17 8.1%

The Nepal Multiple Indicator Cluster Survey (MICS) is an international multi-purpose household survey. A total sample of 512 enumeration areas and 12,800 households was selected for the survey. It was designed to provide estimates for many indicators on the situation of children and women.

Note*:

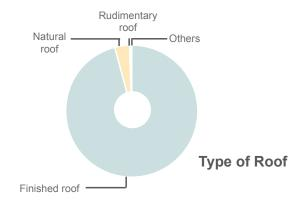
This is a living document. We will be continuously editing and updating with revisions.

Shelter



Type of House Foundation

Type of Outer Wall



		Rural	Urban
Å	% of women using appropriate menstrual hygiene materials	96.5 %	92.8 %
Menstrual Hygiene	% of women with a private place to wash and change	83.1 %	88.6 %

Icons : https://thenounproject.com/

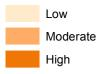
Source : Multiple Indicator Cluster Surveys 2019 and HDI 2019 report

Nepal: Annual expected exposed people to perennial river floods (Gandaki Province)

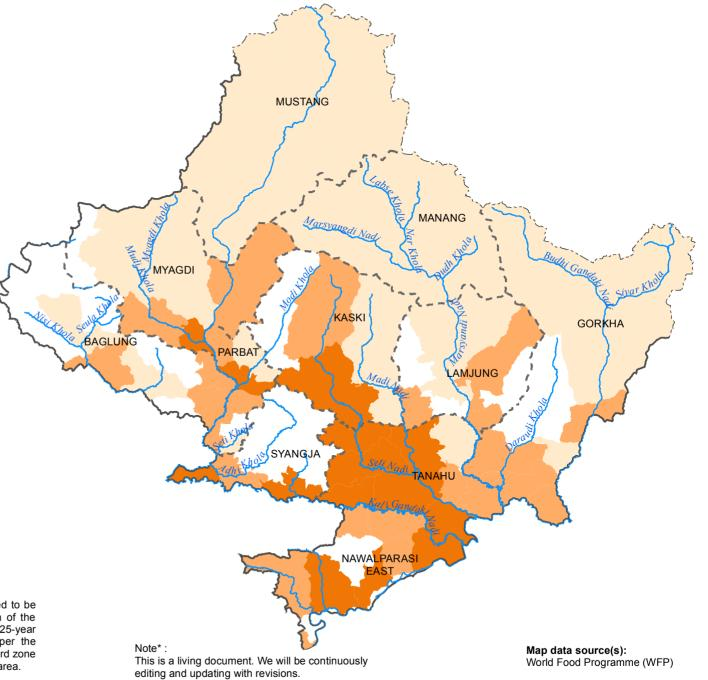
Administrative Boundary

- ---- International Boundary
- Province Boundary
- --- District Boundary
- ----- Major Rivers

No. of people expected to be exposed to Perennial Flood per year

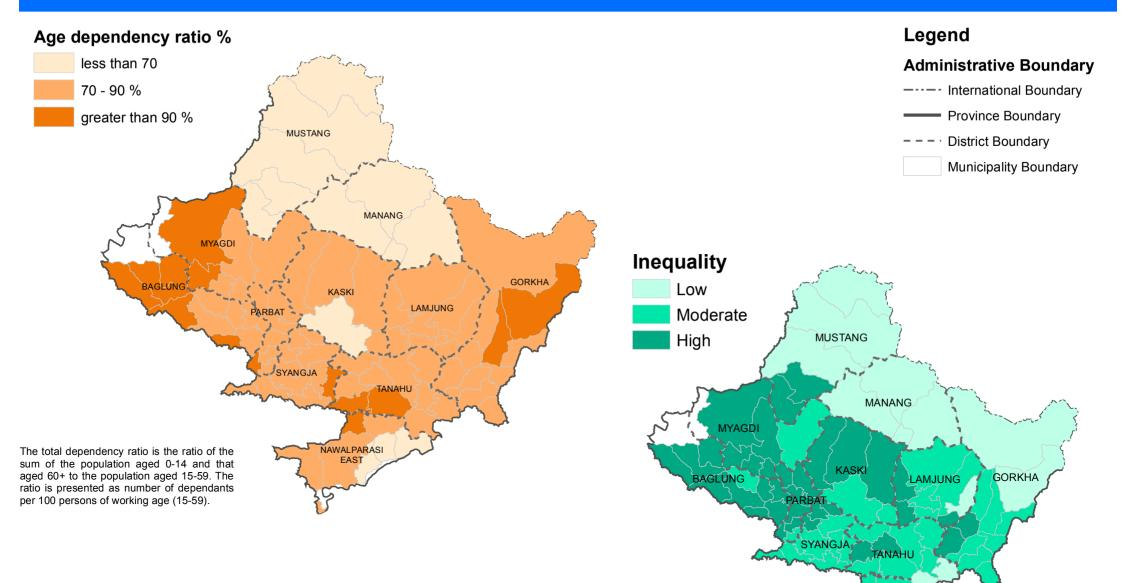


The classification is based on quantile distribution of the calculated values at municipality level. The map shows the relative classification across the country.



The indicator is based on the estimated average number of people expected to be exposed to perennial river floods per year. It results from the combination of the perennial flood hazard zones as defined by the perennial flood hazard map (25-year return period) and the total population living in the exposed areas as per the population density map. The expected number of people exposed in the hazard zone in one year is the yearly average of the total population living in the exposed area.

Vulnerability Indicator - Gandaki province



The classification is based on quantile distribution of the calculated values at municipality level. The map shows the relative classification across the country.

Note* :

This is a living document. We will be continuously editing and updating with revisions.

Map data source(s): Central Bureau of Statistics (CBS) **Dalit Population:** Dalits (the lowest strata of the Hindu caste system) are considered "untouchable" and encounter systemic social and economic exclusion

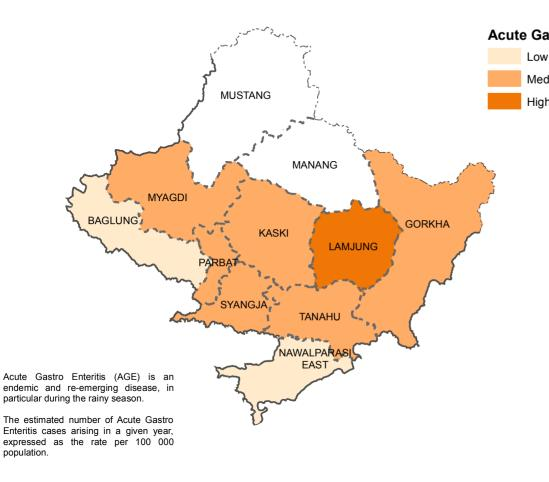
GDI: It measures achievements in the same basic capabilities (dimensions) as the Human Development Index but takes into consideration inequality in achievements between women and men

GEM: It seeks to determine how much women have been empowered or enfranchised to take part in different aspects of public life in comparison with men

Inequality is calculated taking average of Dalit population data, Gender Development Index (GDI) and Gender Empowerment Measure (GEM).

Nepal: Disease Burden Rate Map (Gandaki province)

Acute Gastro Enteritis rate

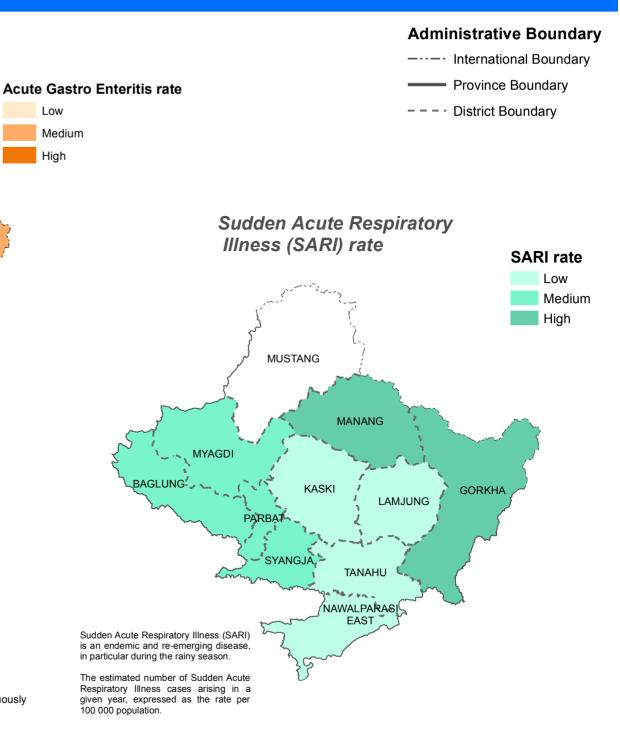


The classification is based on quantile distribution of the values at district level. The map shows the relative classification across the country.

Map data source(s):

Early Warning and Reporting System (EWARS) – Epidemiology and Disease Control Division, Ministry of Health and Population Geodata: DoS/GoN, Note* :

This is a living document. We will be continuously editing and updating with revisions.

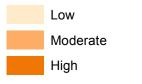


Household affected by natural disaster 2016-2020 (Gandaki province)

Administrative Boundary

- ----- International Boundary
- ----- Province Boundary
- ---· District Boundary

Household affected by natural disaster 2016-2020



The classification is based on quantile distribution of the calculated values at district level. The map shows the relative classification across the country.

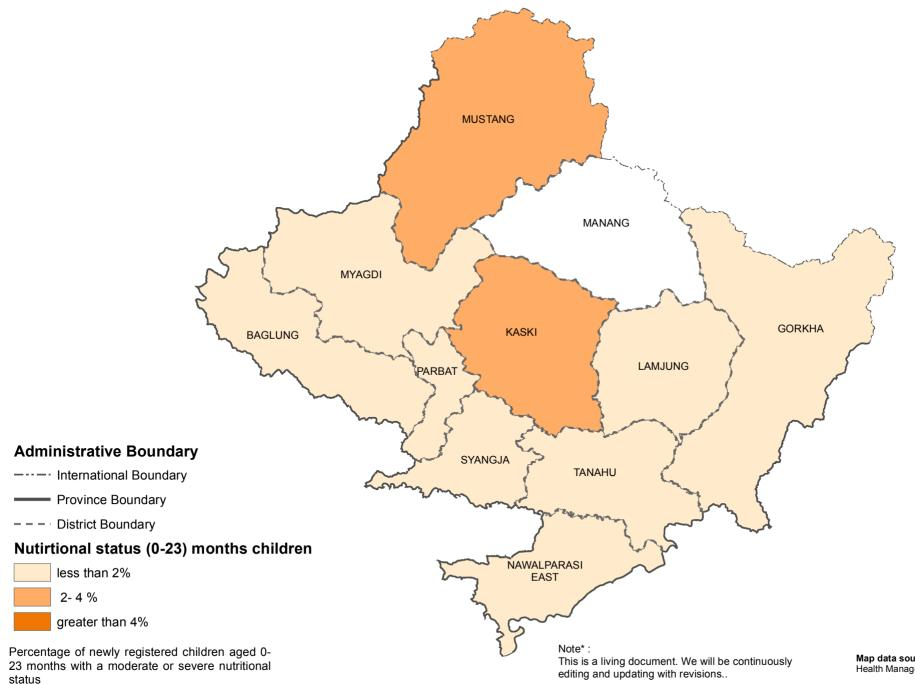
Note* : This is a living document. We will be continuously editing and updating with revisions..

To account for increased vulnerability during the recovery period after a disaster, households affected by recent shocks in the past five years are considered. The affected households from the most recent year are considered fully while affected households from the previous years are scaled down with the factor 0.8, 0.6, 0.4, and 0.2 for the second, third, fourth, and fifth year, respectively, assuming that recovery decreases vulnerability progressively.



Nepal Disaster Risk Reduction Portal

Nutritional status children (0-23 months) - Gandaki province



Map data source(s): Health Management Information Sysytem (HMIS)